

TEMA Technologies Engineering Materials Architecture Journal Director: R. Gulli

e-ISSN 2421-4574 DOI: 10.30682/tema0802 **Vol. 8, No. 2 (2022)**

Issue edited by Editor in Chief: R. Gulli

Cover illustration: "Puente Colgante" or Vizcaya Bridge in Portugalete-Getxo (Biscay, Spain) by Alberto Palacio. © Riccardo Gulli, 2022

Assistant Editors: A.C. Benedetti, C. Mazzoli, D. Prati



e-ISSN 2421-4574 ISBN online 979-12-5477-184-6 DOI: 10.30682/tema0802

Vol. 8, No. 2 (2022)

Year 2022 (Issues per year: 2)

Editor in chief Riccardo Gulli, Università di Bologna

Associated Editors

Annarita Ferrante – Università di Bologna Enrico Quagliarini – Università Politecnica delle Marche Giuseppe Margani – Università degli Studi di Catania Fabio Fatiguso – Università Politecnica di Bari Rossano Albatici – Università di Trento

Editorial Board Members

İhsan Engin Bal, Hanze University of Applied Sciences - Groningen Antonio Becchi, Max Planck Institute - Berlin Maurizio Brocato, Paris - Malaquais School of Architecture Marco D'Orazio, Università Politecnica delle Marche Vasco Peixoto de Freitas, Universidade do Porto - FEUP Stefano Della Torre, Politecnico di Milano Giuseppe Di Giuda, Università di Torino Luca Guardigli, Università di Bologna José Luis Gonzalez, UPC - Barcellona Francisco Javier Neila Gonzalez, UPM Madrid Alberto Grimoldi, Politecnico di Milano Antonella Guida, Università della Basilicata Santiago Huerta, ETS - Madrid Richard Hyde, University of Sydney Tullia Iori, Università di Roma Tor Vergata Raffaella Lione, Università di Messina John Richard Littlewood, Cardiff School of Art & Design Camilla Mileto, Universidad Politecnica de Valencia UPV - Valencia Renato Morganti, Università dell'Aquila Francesco Polverino, Università di Napoli Federico II Antonello Sanna, Università di Cagliari Matheos Santamouris, University of Athens Enrico Sicignano, Università di Salerno Lavinia Tagliabue, Università di Torino Claudio Varagnoli, Università di Pescara Emanuele Zamperini, Università di Firenze

Assistant Editors

Cecilia Mazzoli, Università di Bologna Davide Prati, Università di Bergamo Anna Chiara Benedetti, Università di Bologna

Journal director Riccardo Gulli, Università di Bologna

Scientific Society Partner:

Ar.Tec. Associazione Scientifica per la Promozione dei Rapporti tra Architettura e Tecniche per l'Edilizia c/o DICATECH - Dipartimento di Ingegneria Civile, Ambientale, del Territorio, Edile e di Chimica - Politecnico di Bari Via Edoardo Orabona, 4 70125 Bari - Italy Phone: +39 080 5963564

Media Partner:

Edicom Edizioni Via I Maggio 117 34074 Monfalcone (GO) - Italy Phone: +39 0481 484488

5

TEMA: Technologies Engineering Materials Architecture Vol. 8, No. 2 (2022) e-ISSN 2421-4574

Editorial Research perspectives in the domain of the built environment *Riccardo Gulli* DOI: 10.30682/tema08021

CONSTRUCTION HISTORY AND PRESERVATION

Proposal for a new housing model for the inland areas regeneration. The BioVillage 4.0	7
Emanuela D'Andria, Pierfrancesco Fiore, Enrico Sicignano	
DOI: 10.30682/tema0802a	
Brick masonry staircases of the early 20th century: historical research, condition assessment and diagnostic	
investigation of a "transition" construction type	16
Mariella De Fino, Fabio Fatiguso	
DOI: 10.30682/tema0802b	
Technological analysis of a prefabricated timber-based system for the integrated renovation of RC	
framed buildings	30
Carola Tardo, Giuseppe Margani	
DOI: 10.30682/tema0802f	
The marble envelope of the Casa delle Armi by Luigi Moretti: documentary and experimental knowledge	
finalized to digital modeling	44
Marco Ferrero, Gabriella Arena, Adriana Ciardiello, Federica Rosso	
DOI: 10.30682/tema0802h	
The disused precious stone elements are not CDWaste. A digital management chain to save them	56
Raffaella Lione, Ornella Fiandaca, Fabio Minutoli, Alessandra Cernaro, Luis Manuel Palmero	
DOI: 10.30682/tema0802i	
CONSTRUCTION AND BUILDING DEDEODMANCE	
CONSTRUCTION AND BUILDING PERFORMANCE	
Orange peels as a potential ecological thermal insulation material for building application	76

Matteo Vitale, Santi Maria Cascone DOI: 10.30682/tema0802d

Impact of modelling on the assessment of energy performance in existing buildings:	
the case of Concordia Sagittaria	85
Lorna Dragonetti, Davide Prati, Annarita Ferrante	
DOI: 10.30682/tema0802e	
SLICE - Solar Lightweight Intelligent Component for Envelopes: application for the ICARO pavilion	95
Angelo Monteleone, Gianluca Rodonò, Antonio Gagliano, Vincenzo Sapienza	
DOI: 10.30682/tema0802g	
BUILDING AND DESIGN TECHNOLOGIES	
Application of adhesive technology to a new type of glazed panel for curtain walls with an integrated frame	108
Francesco Marchione, Rosa Agliata, Placido Munafò	
DOI: 10.30682/tema0802c	

THE DISUSED PRECIOUS STONE ELEMENTS ARE NOT CDWASTE. A DIGITAL MANAGEMENT CHAIN TO SAVE THEM

Raffaella Lione, Ornella Fiandaca, Fabio Minutoli, Alessandra Cernaro, Luis Manuel Palmero

DOI: 10.30682/tema0802i



e-ISSN 2421-4574 Vol. 8, No. 2 - (2022)

This contribution has been peer-reviewed © Authors 2022. CC BY 4.0 License.

Abstract

One of the most significant contributions to the circular economy that has emerged at the EU level (EU Protocol 2016) is the optimized management of the entire construction and demolition waste (CDWaste) chain: from selective dismantling to reuse in the building process as materials/ products/components. The aim of this study has been to contribute to this systematization process of the currently not converging but stimulating initiatives by proposing an investigation for the Valuable Stone Elements Waste (VSEWaste) chain, removed in the process of replacement operations. In particular, we note that they have a sort of added value that demolition does not cancel, both for the nobility of the raw material and the processing they received, which is not always replicable nowadays. So they deserve separate treatment in the broader field of advanced circular building design, capable of harnessing the full potential that this type of waste can still express.

On the basis of an analysis of the best practices pioneered in several EU pilot projects, the digitalization of all the management phases of this CDWaste class has been undertaken: specifying the most suitable production chain; implementing analog cataloging based on shared but specific criteria; drawing up, using BIM tools, an inventory of waste, to be assessed on a representative sample; identifying marketing systems for dismantled stone elements relevant to a given geographical area.

Keywords

Valuable Stone Elements (VSE) Waste, Marketplace, BIM (Building Information Model/Modelling/Management), GIS (Geographic Information System), Central and Maritime Station of Messina.

Raffaella Lione*

Dipartimento di Ingegneria, Università degli Studi di Messina, Messina (Italy)

Ornella Fiandaca

Dipartimento di Ingegneria, Università degli Studi di Messina, Messina (Italy)

Fabio Minutoli

Dipartimento di Ingegneria, Università degli Studi di Messina, Messina (Italy)

Alessandra Cernaro

Dipartimento di Ingegneria, Università degli Studi di Messina, Messina (Italy)

Luis Manuel Palmero

Departamento de Construcciones Arquitectónicas, Universitat Politècnica de València, Valencia (Spain)

* Corresponding author: e-mail: raffaella.lione@unime.it

1. THE DESTINY IN THE EUROPEAN COMMUNITY OF THE VALUABLE STONE ELEMENTS (VSE) WASTE FROM SELECTIVE DEMOLITION

In the cultural framework laid down by the European Union for the management of construction and demolition waste (CDWaste), it appears that the emphasis is directed mainly towards their recycling, as an activity that implies paths to turn them into resources through an end-of-waste process, and their feeding back into industrial production cycles [1–3].

For this study, attention was paid to a specific category of CDWaste, i.e., the valuable building elements that result from selective demolition; these do not necessarily have to undergo a recycling, energy recovery, or dumping process; instead, they can be reused through minor adjustments. So, the focus was on fragments of stone artifacts, more or less remarkable, resulting from decommissioning, removal, and demolition in the context of interventions on the built environment that have appeared to be quite unrelated to safeguarding and protecting instances. There seems to be no urge to document these operations, let alone preserve for future generations the marks that natural aging and cultural history have left on these elements, imprinting unreproducible traces of our past that make them a precious resource.

For this reason, an early reflection addressed the concept of value, filtered not so much and not only through the quality of the stone material that characterizes these wastes but also through the rarity of the lithotype used, the craftsman's expertise (i.e., adherence to the best practice), the state of conservation, the dimensional parameters, and other factors that should be incorporated into the assessment of each fragment foreseeable fate.

It should be emphasized that construction and demolition waste introduced in the EWC code 17 class of the European Waste Catalogue (Decision 2000/532/EC) does not explicitly include stone materials, not to mention valuable ones. It is hence essential to highlight the peculiarities and importance of this category, which cannot be overlooked, let alone directed towards the most widespread recycling process, namely the production of aggregates. This vision would implicate only their crushing and use in embankments and backfills or, more rarely, as a prised aggregate in the formulation of mixtures for artificial stone (Stonethica and Catalyst from marble milling waste).

An overview carried out on some maintenance operations has pointed out two opposing tendencies: strict conservation of each stone element through removal, restoration, and reassembly, even if relocated; replacement after removal, with imitations (*simulacra*) being put in place, and indifference to what has been removed, considered as waste to be disposed of in landfills.

The first case, for which there is no question of the fate of the parts concerned, has been found in the context of historical architecture, whenever the concept of memory has prevailed over the pragmatism of the choices: relics are dismantled, collated and when not stored in a museum, put back in situ, or elsewhere, to reassert their historical-architectural value associated with the formal composition and/or the quality of the material (capitals, friezes, architraves, columns, etc.) [4]. In the second case, which has been proposed in many rehabilitation projects of 20th Century Architecture, disposal in land-fills of the items removed has been – except in rare cases – the norm, as if artificial stone elements, thin slab claddings, litho-ceramic finishes, could not achieve a sufficient degree of interest for conservation or, at least, reuse in other contexts [5, 6].

Regarding the latter case, it could question the criteria employed for (Fig. 1):

- the maintenance throughout the years of the veined Carrara marble cladding of the Casa delle Armi at the Foro Italico [7] in Rome (Luigi Moretti, 1933-1937), where the detachment of slabs, set in *a sorella* pattern, without offset between joints as if they were a malleable plaster, has been partially braced with improper fixings made with nails or threaded pins;
- the complete replacement of the peperino slabs on the main façade of the Central Station [8] of Reggio Calabria (Angiolo Mazzoni 1936-1938), which were all discarded and disposed of in landfills;
- the successive substitutions of the Alcamo pinkish travertine slabs in the Central and Maritime Station [9] of Messina (Angiolo Mazzoni, 1934-1940) with different lithotypes and the waste storage occasionally used as a quarry for minor repairs;
- other instances where «in the last decades, these precious and vulnerable claddings have been subjected to various interventions that clearly show the widespread tendency to rebuild, restore and correct, rather than to find specific solutions to preserve material authenticity» [5].

The decision to return to a meaning congruent with the conservative instances, the one that should guide the restoring procedures for the operations of replacement of valuable stone elements, which belong to this praxis, has prompted a second reflection: how the relics removed from the buildings could be returned to a global construction market, where they would cease to be waste and take on the role of a resource that could be used elsewhere, valuable precisely because of the added value layered on the material over time.

A futuristic topic entailing the digitized circular management of CDWaste has been explored here and



Rome. Academy of Fencing at the Mussolini Forum, Luigi Moretti 1933-1937. On the right, a detail of the stone cladding of the south façade in which numerous replacement slabs, misaligned or out of plane slabs and traces of mechanical fixings added over the years are evident. (Photos by M. Ferrero).



Reggio Calabria. Central Station, Angiolo Mazzoni 1936-1938. On the right, the rehabilitation worksite of the main façade carried out in 2018 and the façade with the new slabs in place. The original marble cladding has been "pulled down, demolished and thrown away" (left and right down photos by R. Castiglia, right up [8]).



Messina. Central and Maritime Station, Angiolo Mazzoni 1934-1940. On the right, a detail of the original Alcamo travertine slab cladding compared with others replaced during the maintenance work carried out (1960-2000 span). (Photos by A. Cernaro).

Fig. 1. Maintenance interventions of 20th Century Architectures examined, which have produced slabs of valuable stone material disposed to landfills.

specifically applied to a highly representative pilot study: the dismantling over time, due to inconsistent maintenance, of the stone cladding of Messina's Central and Maritime Station. The designer, Angiolo Mazzoni, purposely determined the railway complex identity through the choice of material, dimensions, arrangement, and texture of the slabs, as well as through their laying procedure.

None of these factors guided the ensuing works on the stone cladding, except for the rehabilitation after World War II, the only one in which an attempt was made to preserve the specific nature of the railway complex. The maintenance of the 1980s and the restoration of the 2000s disregarded any demand to preserve the original cladding. In fact, slabs of Tivoli travertine were used, or, in any case, travertine of a different color and texture, laid with vertical veining, often thinner than the original ones, with the reduced depth being compensated for by significant layers of mortar as an infill. In addition, there are hints of gaps or misalignments due to negligent workmanship, and, above all, there is an evident lack of concern for the fate of the replaced slabs, some of which are carelessly stacked nearby.

It is precisely to safeguard conservative instances that this contingency has been adopted as a paradigm for the circular management of valuable stone waste (in the specific case, the travertine slabs that will be disposed of), by envisioning a digital chain investigated from the selective demolition to the reintroduction of these waste building elements into a unique and innovative production cycle.

2. A VIRTUOUS DIGITAL CHAIN FOR CIRCULAR VSEW MANAGEMENT

Even if, in the past, people "built by destroying", at the same time, they "destroyed by building", meaning that whatever was demolished, pulled down, dilapidated, or deleted had seldom merely been wasted. Using *spolia* has been a constant feature in historical buildings that show cultural stratifications in which demolition appears as a productive stage in relation to the pursued transformation objectives [4].

A lost awareness, this one, which only the last century is attempting to revive by including it in the current concepts of sustainability – conservation of material and energy resources, reduction of emissions and waste – and of the circular economy that redefines the lifecycle of materials from "cradle to cradle". It is thus necessary not to set construction against demolition but to set it against deconstruction, an inverse and specular procedure that can lead, as far as possible, to a selective repurposing of the constituent parts, to be directed to different uses compatible with the inherent value of each of them.

In this sense, these valuable building components, when, for some reason, not restored and kept *in situ*, should be selectively removed and managed through a hierarchical digital chain, envisioned as consisting of four steps in a previous study carried out by authors based on state of the art [10, 11].

The Registry of dismantled stone waste is the first stage in prefiguring its reuse. The analog approach to classification criteria cannot ignore the value identifiers that each piece carries with it: rock type (waste code), quarry depletion, size and type of surface finish, state of conservation, and other peculiar data.

Digital conversion is a second complementary level that should assume reasonable scenarios related to each specific worksite. The aim is to keep in archive valuable stone building elements dismantled from their original site to protect them despite their decontextualization, sometimes questionable. The cataloging activity includes, as a priority, BIM modeling of the item to be decommissioned, with emphasis on the identification of the composing parts, points, or lines of reciprocal joining obtained from survey operations or the design documentation. Supplementary tools to parametric methodology will then allow each conceivable scenario to be virtualized through an easy implementation of abacuses to assess quality and amount and/or end-of-life assumptions to ensure effectiveness and viability.

At this point, the construction of a virtuous digital supply chain must reach the third stage by introducing each BIM-based inventory into a digital platform for commercialization where all the operators involved in the supply-demand pair could meet. Marketplaces, and

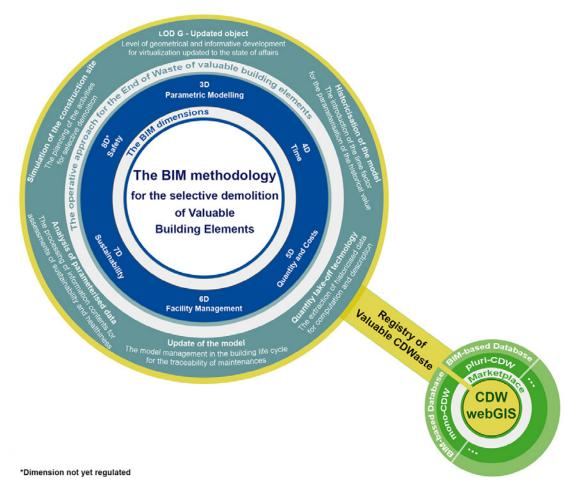


Fig. 2. A first hypothesis of the supply chain for CDWaste digital management. (Drawing by the Authors [11]).

those comprising construction and demolition waste, were thoroughly investigated to verify their functional structure, their correlations with structuring databases, the potential they hold, and the still unresolved loopholes to outline a hypothetical platform for VSEWaste.

Finally, but still in progress, the fourth tier of the hierarchy was addressed. It consists of a GIS (to be implemented as a WEBGIS) to determine its role and place in the digital supply chain, whether it should concern an inherent access part to the conceived marketplace or should be a container in which all the implemented and implementable datasets will be organized, through georeferencing (Fig. 2).

3. SUPPLY CHAIN STAGES FOR VSEWASTE DIGITAL MANAGEMENT

The phases, already developed as crucial moments of the investigation aimed at building the digital supply chain of valuable stone waste, are outlined below; for each of them, the results achieved and the effects on the case study of the methodology will be analyzed as follows:

- cataloging criteria for valuable stone elements;
- BIM-based Digital Registry of Valuable Stone Elements Waste (VSEWaste);
- marketing platforms modeled on marketplaces.

3.1. CATALOGING CRITERIA FOR VALUABLE STONE ELEMENTS

Recent developments such as teleworking, broadband, 5G, BIM and GIS software, and e-commerce are all equally emerging and competing premises in the development of the idea, which is presented here, to deploy the latest technologies to establish an open, continuously implementable and global market for some "scrap/ 8. Recommended template for inventory of building element

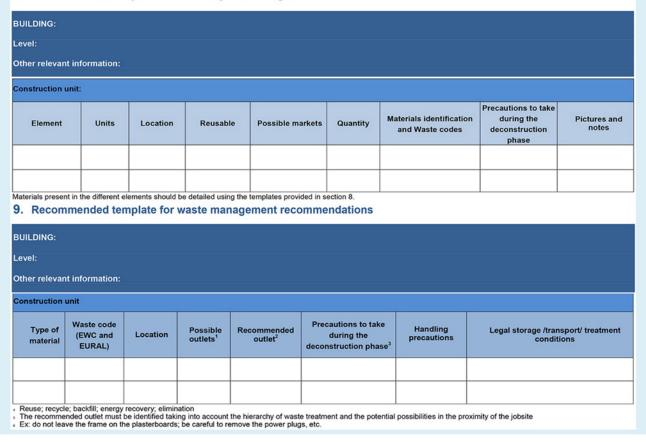


Fig. 3. EC cataloging tools for CDWaste management.

waste" (authors' note: between quotation marks because these are not materials that can be classified in this way, but genuine resources, sometimes precious) of stone elements, which do not come directly from quarries or processing centers, but mainly from sites of work on existing buildings.

State of the art holds up promising trends aimed mainly at the entire lifecycle of buildings, for which a cultural revolution is called for right from the early design stages. In that sense, several projects and academic studies have developed the concept of the Material Passport [12], devised for a circular economy of the construction sector that does not disperse or discard waste. It recommends a relatively complete classification of the construction materials of each project, specifying their physical, chemical, and biological properties, without overlooking the ecological quality aspects linked to their entire lifecycle, up to outlining the framework of a document certifying their identity, healthiness, and potential end-of-life scenarios.

With a focus on the demolition and renovation stages of the existing building stock, the European Union has suggested templates for the inventory of building elements and component materials (Fig. 3) for a preliminary assessment of the waste generated. The rating criteria are geared towards a marketing policy that relies on summary descriptions of quantity, geographical area, EWC code, target, and potential markets [1-3]. At the national level, in Italy, only the Abruzzo Region, in 2010, for obvious reasons related to the earthquake that hit this territory, issued directives to reduce the production of construction and demolition waste by increasing its reuse and recycling (in compliance with LR 45/2007 Norme per la gestione integrata dei rifiuti e s.m.i.), entrusting the municipalities with the task of recording the waste produced within each intervention [13].

Not one of the criteria considered addresses the cultural value, which by going beyond the contribution of waste reduction to a global sustainability problem,

1.1 Current name of buildings/urban scheme/landscape/garden 1.1 Current name of former name 1.2 Variant of former name 1.3 Vurnent name of former name 1.4 Town 1.4 Town 1.5 Province/state 1.7 Country 1.8 Autional grid reference; current typology; former/original/variant 1.7 Country 1.8 National grid reference 1.9 Classification/typology 1.10 Protections status & date 1.2 Status of protection 1.1 Original brie/Funzose 2.1 Diriginal brie/Funzose 2.2 Summary of development 2.3 Relevant persons/completion 2.4 Other associated with building(s)/site 2.5 Significant alterations with dates 2.5 Summary of development 2.6 Current use 2.6 Current use 2.7 Current condition 3.1 Site/building 3.2 Current use 3.2 Context on 3.3 Present (physical) condition 3.3 Present (physical) condition 3.4 Other associated with building (s) 3.5 Context on 3.6 Current use 3.2 Constructon	Minimum Documentation Fiche	Full documentation Fiche
1.1 Current name of building 1.1 Data for identification 1.2 Variant or former name [current name; former/original/variant name; number(s) and name(s) of street(s); town; province/state, post code; block; lot; country; national 1.4 Town topographical grid reference; current typology; former/original/variant 1.5 Province/state typology; comments on typology; former/original/variant 1.6 Zip code 1.7 Country 1.8 National grid reference 1.9 Classification/typology 1.10 Protection status & date 1.2 Status of protection 1.3 Visually or functionally related building(s/site(s) 2. History of building 2.1 Original brief/purpose See 2.2 Summary of development 2.2 Dates: commission/completion 2.1 Chronology 2.4 Others associated with building (s)/site 2.5 Significant alterations with dates 2.5 Significant alterations with dates 2.5 Summary of important changes after completion 3.1 General description 3.1 Site/building character 3.1 General description 3.1 Site/building character 3.2 Courrent use 3.2 Current use See 2.6 Current use 3.2 Current use See 2.6 C		arden
13 Number & name of street street(s); town; province/state; post code; block; lot; country; national topographical grid reference; current typology; former/original/variant typology; former/original/variant typology; former/original/variant typology; comments on typology] 1.6 Zip code		
13 Number & name of street street(s); town; province/state; post code; block; lot; country; national topographical grid reference; current typology; former/original/variant typology; former/original/variant typology; former/original/variant typology; comments on typology] 1.6 Zip code	1.2 Variant or former name	[current name; former/original/variant name; number(s) and name(s) of
1.5 Province/state typology; comments on typology] 1.6 Zip code 1.7 Country 1.8 National grid reference 1.9 Classification/typology 1.10 Protection status & date 1.2 Status of protection 1.3 Visually or functionally related building(s)/site(s) 2 2 2 1.0 reprotection status & date 1.3 Visually or functionally related building(s)/site(s) 2 2 2 2 2 2 2 2 2 2 2 1 2 1 2 2 2 2 3 2 2 1 2 3 2 1 2 1 2 1 2 1 2 2 2 1 2 1 2 2	1.3 Number & name of street	
1.6 Zip code 1.7 Country 1.8 National grid reference 1.9 Classification/typology 1.10 Protection status & date 1.2 Status of protection 1.3 Visually or functionally related building(s)/site(s) 2.1 Biotry of building 2.1 Original brief/purpose See 2.2 Summary of development 2.2 Dates: commission/completion 2.1 Chronology 2.3 Architectural and other designers 2.3 Relevant persons/organizations 2.4 Others associated with building 2.4 Other persons/events associated with building(s)/site 2.5 Significant alterations with dates 2.5 Summary of important changes after completion 2.6 Current use See 3.2 Current use 2.7 Current condition See 3.3 Present (physical) condition 3.1 General description 3.1 Site/building character 3.2 Construction See 2.6 Current use See 2.6 Current tase 3.2 Current use See 2.6 Current condition 3.3 Present (physical) condition 3.3 Construction 3.3 Present (physical) condition 3.4 Othe(s) on context, potential developments 4.1 Technical 4.1 Technical 4.1 Technical	1.4 Town	topographical grid reference; current typology; former/original/variant
1.7 Country 1.8 National grid reference 1.9 Classification/typology 1.10 Protection status & date 2. History of building 2.1 Original brie/purpose 2.2 Dates: commission/completion 2.1 Original brie/purpose 2.3 Architectural and other designers 2.3 Architectural and other designers 2.4 Others associated with building 2.4 Others associated with building 2.5 Significant alterations with dates 2.5 Current use 2.6 Current use 3.1 General description 3.1 General description 3.1 General description 3.1 General description 3.2 Current use 3.2 Construction See 2.6 Current use 3.2 Current see 3.2 Current use 3.4 Note(s) on context, potential developments	1.5 Province/state	typology; comments on typology]
1.8 National grid reference 1.9 Classification/typology 1.10 Protection status & date 1.10 Protection status & date 1.2 Status of protection 2.1 Original brief/purpose 2.1 Original brief/purpose 2.2 Dates: commission/completion 2.1 Original brief/purpose 2.2 Dates: commission/completion 2.1 Architectural and other designers 2.3 Architectural and other designers 2.4 Other associated with building 2.4 Other associated with building (s)/site 2.5 Significant alterations with dates 2.5 Significant alterations with dates 2.6 Current use 3.0 Everaption 3.1 Site/building character 3.2 Construction See 2.6 Current use 3.2 Construction 3.3 Context 4.1 Technical 4.1 Technical<	1.6 Zip code	_
1.9 Classification/typology 1.10 Protection status & date 1.2 Status of protection 2.1 History of building 2.1 Original brie/purpose 2.2 Dates: commission/completion 2.1 Original brie/purpose 2.2 Dates: commission/completion 2.1 Original brie/purpose 2.2 Summary of development 2.3 Architectural and other designers 2.3 Architectural and other designers 2.4 Others associated with building 2.4 Others associated with building(s)/site 2.5 Significant alterations with dates 2.5 Summary of important changes after completion 2.6 Current use 3.0 Corrent use 3.0 Construction 3.1 General description 3.1 General description 3.1 General description 3.2 Current use See 2.6 Current use See 2.6 Current use See 2.6 Current use See 2.6 Current see 4.1 Technical 4.1 Technical 4.2 Social 4.3 Cultural and esthetic 4.3 Cultural a asthetic <	1.7 Country	—
1.10 Protection status & date 1.2 Status of protection 2. History of building 2.1 Original brief/purpose See 2.2 Summary of development 2.2 Dates: commission/completion 2.1 Chronology See 2.1 Original brief/purpose 2.2 Summary of development 2.2 Dates: commission/completion 2.1 Chronology See 2.1 Original brief/purpose 2.2 Summary of development 2.3 Architectural and other designers 2.3 Relevant persons/organizations 2.4 Other associated with building 2.4 Other persons/events associated with building(s)/site 2.5 Significant alterations with dates 2.5 Summary of important changes after completion 2.6 Current use See 3.2 Current use 2.7 Current condition See 3.3 Present (physical) condition 3.1 General description 3.1 Site/building character 3.2 Construction 3.2 Current use See 2.6 Current use 3.2 Current use See 2.6 Current use 3.2 Current use 4.4 Evaluation 4.1 Technical 4.1 Technical 4.1 Technical 4.2 Social 4.2 Social 4.3 Cultural and aesthetic 4.4 Canonical status (local, national, interm	1.8 National grid reference	
1.10 Protection status & date 1.2 Status of protection 2. History of building 2.1 Original brief/purpose See 2.2 Summary of development 2.2 Dates: commission/completion 2.1 Chronology See 2.1 Original brief/purpose 2.2 Summary of development 2.2 Dates: commission/completion 2.1 Chronology See 2.1 Original brief/purpose 2.2 Summary of development 2.3 Architectural and other designers 2.3 Relevant persons/organizations 2.4 Other associated with building 2.4 Other persons/events associated with building(s)/site 2.5 Significant alterations with dates 2.5 Summary of important changes after completion 2.6 Current use See 3.2 Current use 2.7 Current condition See 3.3 Present (physical) condition 3.1 General description 3.1 Site/building character 3.2 Construction 3.2 Current use See 2.6 Current use 3.2 Current use See 2.6 Current use 3.2 Current use 4.4 Evaluation 4.1 Technical 4.1 Technical 4.1 Technical 4.2 Social 4.2 Social 4.3 Cultural and aesthetic 4.4 Canonical status (local, national, interm	1.9 Classification/typology	—
2. History of building See 2.1 Summary of development 2.2 Dates: commission/completion 2.1 Chronology See 2.1 Original brief/purpose 2.2 Summary of development 2.3 Architectural and other designers 2.3 Relevant persons/organizations 2.4 Others associated with building 2.4 Other persons/organizations 2.5 Significant alterations with dates 2.5 Summary of important changes after completion 2.6 Current use See 3.2 Current use 2.7 Current condition See 3.3 Present (physical) condition 3.1 General description 3.1 Site/building character 3.2 Construction See 2.6 Current use See 2.6 Current use 3.2 Current use See 2.6 Current use 4.4 Note(s) on context, potential developments 4.1 Technical 4.1 Technical 4.2 Social 4.2 Social 4.3 Cultural & aesthetic 4.3 Cultural and aesthetic		1.2 Status of protection
2.1 Original briet/purpose See 2.2 Summary of development 2.2 Dates: commission/completion 2.1 Chronology See 2.1 Original briet/purpose 2.2 Summary of development 2.3 Architectural and other designers 2.3 Relevant persons/organizations 2.4 Others associated with building 2.4 Other persons/events associated with building(s)/site 2.5 Significant alterations with dates 2.5 Summary of important changes after completion 2.6 Current use See 3.2 Current use 2.7 Current condition See 3.3 Present (physical) condition 3.1 General description 3.1 Site/building character 3.2 Construction See 2.6 Current use See 2.6 Current use 3.2 Current use See 2.6 Current use 3.4 Note(s) on context, potential developments 4.1 Technical 4.1 Technical 4.2 Social 4.2 Social 4.3 Cultural & aesthetic 4.3 Cultural and aesthetic 4.4 Canonical status (local, national, international) 4.4 Historical 4.5 Historical developmentes 4.5 General asse		1.3 Visually or functionally related building(s)/site(s)
2.2 Dates: commission/completion 2.1 Chronology See 2.1 Original brief/purpose 2.2 Summary of development 2.3 Architectural and other designers 2.3 Relevant persons/organizations 2.4 Others associated with building 2.4 Other persons/events associated with building(s)/site 2.5 Significant alterations with dates 2.5 Summary of important changes after completion 2.6 Current use See 3.2 Current use 2.7 Current condition See 3.3 Present (physical) condition 3.1 General description 3.1 Site/building character 3.2 Construction 3.1 Site/building character 3.2 Construction 3.2 Current use See 2.6 Current use 3.4 Note(s) on context, potential developments 4.1 Technical 4.1 Technical 4.2 Social 4.2 Social 4.3 Cultural & aesthetic 4.3 Cultural and aesthetic 4.4 Canonical status (local, national, international) 4.4 Historical 4.5 Histori	2. History of building	
See 2.1 Original brief/purpose 2.2 Summary of development 2.3 Architectural and other designers 2.3 Relevant persons/organizations 2.4 Others associated with building 2.4 Other persons/events associated with building(s)/site 2.5 Significant alterations with dates 2.5 Summary of important changes after completion 2.6 Current use See 3.2 Current use 2.7 Current condition See 3.2 Current use 3.0 Exerciption 3.1 Site/building character 3.2 Construction 3.2 Current use See 2.6 Current use 4.1 Technical 4.1 Technical 4.1 Technical 4.2 Social 4.2 Social 4.3 Cultural a asthetic 4.3 Cultural and aesthetic 4.4 Canonical status (local, national, international) 4.4 Historical 4.5 Historic and reference values 4.5 General assessment<	2.1 Original brief/purpose	See 2.2 Summary of development
2.3 Architectural and other designers 2.3 Relevant persons/organizations 2.4 Others associated with building 2.4 Other persons/events associated with building(s)/site 2.5 Significant alterations with dates 2.5 Summary of important changes after completion 2.6 Current use See 3.2 Current use 2.7 Current condition See 3.3 Present (physical) condition 3. Description 3.1 Site/building character 3.1 General description 3.1 Site/building character 3.2 Construction See 2.6 Current use See 2.6 Current use 3.2 Current use See 2.6 Current condition 3.3 Present (physical) condition 3.3 Context 3.4 Note(s) on context, potential developments 4. Evaluation 4.1 Technical 4.1 Technical 4.2 Social 4.3 Cultural & aesthetic 4.3 Cultural and aesthetic 4.4 Canonical status (local, national, international) 4.4 Historical 4.5 Historic and reference values 4.5 General assessment 5.1 Archives/written records/ correspondence 5.1 Principal publications (in chronological order) 5.2 Visual material (state location/ address) <td>2.2 Dates: commission/completion</td> <td>2.1 Chronology</td>	2.2 Dates: commission/completion	2.1 Chronology
2.4 Others associated with building 2.4 Other persons/events associated with building(s)/site 2.5 Significant alterations with dates 2.5 Summary of important changes after completion 2.6 Current use See 3.2 Current use 2.7 Current condition See 3.3 Present (physical) condition 3.0 Description 3.1 Site/building character 3.1 General description 3.1 Site/building character 3.2 Construction See 2.6 Current use See 2.6 Current use 3.2 Current ondition S.2 Construction 3.3 Present (physical) condition See 2.6 Current use 3.2 Current use See 2.6 Current ondition 3.3 Present (physical) condition 3.3 Context 3.4 Note(s) on context, potential developments 4. Evaluation 4.1 Technical 4.1 Technical 4.2 Social 4.3 Cultural & aesthetic 4.3 Cultural and aesthetic 4.4 Canonical status (local, national, international) 4.4 Historical 4.5 Historic and reference values 4.5 General assessment 5.1 Principal references 5.1 Archives/written records/ correspondence 5.1 Principal references 5.1 Archives/written records/ correspondence	See 2.1 Original brief/purpose	2.2 Summary of development
2.5 Significant alterations with dates 2.5 Summary of important changes after completion 2.6 Current use See 3.2 Current use 2.7 Current condition See 3.3 Present (physical) condition 3. Description 3.1 Site/building character 3.2 Construction 3.2 Current use See 2.6 Current use 3.2 Current use See 2.6 Current condition 3.3 Present (physical) condition 3.3 Context 3.4 Note(s) on context, potential developments 4. Evaluation 4.1 Technical 4.1 Technical 4.2 Social 4.3 Cultural & aesthetic 4.3 Cultural and aesthetic 4.4 Canonical status (local, national, international) 4.4 Historical 4.5 Historic and reference values 4.5 General assessment 5.1 Principal references 5.1 Archives/written records/ correspondence 5.2 Visual material attached 5.3 Visual material (state location/ address)	2.3 Architectural and other designers	2.3 Relevant persons/organizations
2.6 Current use See 3.2 Current use 2.7 Current condition See 3.3 Present (physical) condition 3. Description 3.1 Site/building character 3.1 General description 3.1 Site/building character 3.2 Construction 3.2 Current use See 2.6 Current use 3.2 Current use See 2.6 Current condition 3.3 Present (physical) condition 3.3 Ontext 3.4 Note(s) on context, potential developments 4. Evaluation 4.1 Technical 4.1 Technical 4.1 Technical 4.2 Social 4.2 Social 4.3 Cultural & aesthetic 4.4 Canonical status (local, national, international) 4.4 Historical 4.5 Historic and reference values 4.5 General assessment 5.1 Principal references 5.1 Archives/written records/ correspondence 5.2 Visual material attached 5.3 Visual material (state location/ address)	2.4 Others associated with building	2.4 Other persons/events associated with building(s)/site
2.7 Current condition See 3.3 Present (physical) condition 3. Description 3.1 Site/building character 3.2 Construction 3.1 Site/building character 3.2 Construction 3.2 Current use See 2.6 Current use 3.2 Current use See 2.6 Current condition 3.3 Present (physical) condition 3.3 Context 3.4 Note(s) on context, potential developments 4.1 Technical 4.1 Technical 4.2 Social 4.2 Social 4.3 Cultural & aesthetic 4.3 Cultural and aesthetic 4.4 Canonical status (local, national, international) 4.4 Historical 4.5 Historic and reference values 4.5 General assessment 5.1 Principal references 5.1 Archives/written records/ correspondence 5.2 Visual material attached 5.3 Visual material (state location/ address)	2.5 Significant alterations with dates	2.5 Summary of important changes after completion
3. Description 3.1 Steven to the term of polyton beam of the term of	2.6 Current use	See 3.2 Current use
3.1 General description 3.1 Site/building character 3.2 Construction 3.2 Current use See 2.6 Current use 3.2 Current use See 2.6 Current condition 3.3 Present (physical) condition 3.3 Context 3.4 Note(s) on context, potential developments 4. Evaluation 4.1 Technical 4.1 Technical 4.1 Technical 4.2 Social 4.2 Social 4.3 Cultural & aesthetic 4.3 Cultural and aesthetic 4.4 Canonical status (local, national, international) 4.5 General assessment 5. Documentation 5.1 Principal references 5.1 Archives/written records/ correspondence 5.2 Visual material attached 5.3 Visual material (state location/ address)	2.7 Current condition	See 3.3 Present (physical) condition
3.2 Construction 3.2 Current use See 2.6 Current condition 3.3 Present (physical) condition 3.3 Context 3.4 Note(s) on context, potential developments 4. Evaluation 4.1 Technical 4.1 Technical 4.1 Technical 4.2 Social 4.2 Social 4.3 Cultural & aesthetic 4.3 Cultural and aesthetic 4.4 Canonical status (local, national, international) 4.4 Historical 4.5 Historic and reference values 4.5 General assessment 5. Documentation 5.1 Archives/written records/ correspondence 5.2 Visual material attached 5.3 Visual material (state location/ address)	3. Description	
See 2.6 Current use 3.2 Current use See 2.6 Current condition 3.3 Present (physical) condition 3.3 Context 3.4 Note(s) on context, potential developments 4. Evaluation 4.1 Technical 4.1 Technical 4.1 Technical 4.2 Social 4.2 Social 4.3 Cultural & aesthetic 4.3 Cultural and aesthetic 4.4 Canonical status (local, national, international) 4.4 Historical 4.5 Historic and reference values 4.5 General assessment 5. Documentation 5.1 Archives/written records/ correspondence 5.2 Visual material attached 5.3 Visual material (state location/ address)	3.1 General description	3.1 Site/building character
See 2.6 Current condition 3.3 Present (physical) condition 3.3 Context 3.4 Note(s) on context, potential developments 4. Evaluation 4.1 Technical 4.1 Technical 4.1 Technical 4.2 Social 4.2 Social 4.3 Cultural & aesthetic 4.3 Cultural and aesthetic 4.4 Canonical status (local, national, international) 4.4 Historical 4.5 Historic and reference values 4.5 General assessment 5. Documentation 5.1 Archives/written records/ correspondence 5.2 Visual material attached 5.3 Visual material (state location/ address)	3.2 Construction	
3.3 Context 3.4 Note(s) on context, potential developments 4. Evaluation 4.1 Technical 4.1 Technical 4.1 Technical 4.2 Social 4.2 Social 4.3 Cultural & aesthetic 4.3 Cultural and aesthetic 4.4 Canonical status (local, national, international) 4.4 Historical 4.5 Historic and reference values 4.5 General assessment 5. Documentation 5.1 Archives/written records/ correspondence 5.2 Visual material attached 5.3 Visual material (state location/ address)	See 2.6 Current use	3.2 Current use
4. Evaluation 4.1 Technical 4.2 Social 4.2 Social 4.3 Cultural & aesthetic 4.4 Canonical status (local, national, international) 4.4 Historical 4.5 General assessment 5. Documentation 5.1 Principal references 5.2 Visual material attached 5.3 Visual material attached	See 2.6 Current condition	3.3 Present (physical) condition
4.1 Technical 4.1 Technical 4.2 Social 4.2 Social 4.3 Cultural & aesthetic 4.3 Cultural and aesthetic 4.4 Canonical status (local, national, international) 4.4 Historical 4.5 Historic and reference values 4.5 General assessment 5. Documentation 5.1 Principal references 5.1 Archives/written records/ correspondence 5.2 Visual material attached 5.3 Visual material (state location/ address)	3.3 Context	3.4 Note(s) on context, potential developments
4.2 Social 4.2 Social 4.3 Cultural & aesthetic 4.3 Cultural and aesthetic 4.4 Canonical status (local, national, international) 4.4 Historical 4.5 Historic and reference values 4.5 General assessment 5. Documentation 5.1 Principal references 5.1 Archives/written records/ correspondence 5.2 Visual material attached 5.3 Visual material (state location/ address)	4. Evaluation	
4.3 Cultural & aesthetic 4.3 Cultural and aesthetic 4.4 Canonical status (local, national, international) 4.4 Historical 4.5 Historic and reference values 4.5 General assessment 5. Documentation 5.1 Principal references 5.1 Archives/written records/ correspondence 5.2 Visual material attached 5.3 Visual material (state location/ address)	4.1 Technical	4.1 Technical
4.4 Canonical status (local, national, international) 4.4 Historical 4.5 Historic and reference values 4.5 General assessment 5. Documentation 5.1 Principal references 5.1 Archives/written records/ correspondence 5.2 Visual material attached 5.3 Visual material (state location/ address)	4.2 Social	4.2 Social
4.4 Historical 4.5 Historic and reference values 4.5 General assessment 5. Documentation 5.1 Principal references 5.1 Archives/written records/ correspondence 5.2 Visual material attached 5.3 Visual material (state location/ address)	4.3 Cultural & aesthetic	4.3 Cultural and aesthetic
4.5 General assessment 5. Documentation 5.1 Principal references 5.1 Archives/written records/ correspondence 5.2 Visual material attached 5.3 Visual material (state location/ address)		4.4 Canonical status (local, national, international)
5. Documentation 5.1 Principal references 5.2 Visual material attached 5.2 Visual material attached 5.3 Visual material (state location/ address)	4.4 Historical	4.5 Historic and reference values
5.1 Principal references 5.1 Archives/written records/ correspondence 5.2 Visual material attached 5.2 Principal publications (in chronological order) 5.3 Visual material (state location/ address)	4.5 General assessment	
5.2 Principal publications (in chronological order) 5.2 Visual material attached 5.3 Visual material (state location/ address)		
5.2 Visual material attached 5.3 Visual material (state location/ address)	5.1 Principal references	!
5.4 List documents included in supplementary dossier	5.2 Visual material attached	
		5.4 List documents included in supplementary dossier

Fig. 4. Comparison between the contents of the two forms introduced by the international cultural association DOCOMOMO to describe the heritage of the 20th century: the Minimum Documentation Fiche and the Full one.

targets those identitarian principles inherent in certain essential traits of one culture or another, which must therefore be preserved. In this regard, it could refer to the activity carried out by DOCOMOMO (DOcumentation and COnservation of buildings, sites, and neighborhoods of the MOdern MOvement) for the conservation of 20th Century Architecture, which in two forms, one general and the other synthetic, has attempted to introduce the historical, architectural, and technical data through which the intangible cultural heritage would be described. These, too, have been considered in our pursuit of classification criteria for valuable stone waste (Fig. 4) [14]. In light of the overwhelming prevalence of the old over the new and the consequent exponential growth in maintenance work, which is by all accounts expensive, even too much so when compared to the current funds available for the construction sector, the approach of reclaiming and marketing all decommissioned or deconstructed stone materials appears to be a must.

This approach requires a methodological effort to identify classification criteria and suitable search keys to set up a kind of online market for stone fragments that can meet the needs of the building sector, avoiding wastage and the *ex novo* creation of pieces which, if new, would not blend easily with existing works.

In the proposed solution, a naturally homogeneous time frame has been singled out, that of the Modern experienced and manifested in the 20th Century Architecture, which in this first work hypothesis plays the role of a case model to test the effectiveness of the devised tool, which if "successful" could then be extended to other time spans.

Subdividing the filing of valuable stone waste by epochs allows them to be recorded according to a first homogeneity criterion, that of the techniques and tools with which these stones were crafted. This breakdown constitutes a critical factor for their reuse, capable of ensuring that the material is preserved in its broader meaning of material culture, which must also consider the modification received in a given period and in a given technical and technological context. The chronological perspective appears, in this respect, more relevant and of more significance than the geographical one.

In order to calibrate the digital management chain under consideration here, it was considered correct to ask ourselves what specific goals the chain should pursue in addition to the general one of reducing/recovering/reusing waste. Furthermore, the question was to what categories of users it should be destined to, but also what existing digital tools could or should be referred to and, consequently, what characteristics/properties of materials were to be considered.

The answers, apparently self-evident, are far from obvious and prompted many afterthoughts and refinements as the details came into focus. Actually, the choice of methodological approaches, such as BIM and GIS, was fairly predictable, and yet not without consequences and rather constraining; the possibility of envisioning a multifunctional system capable of equally satisfying the needs of a variety of users has been recognized primarily in researchers, designers/buyers, demolition specialists, not excluding other operators in the supply chain with tasks of storage, repair, restoration, etc., has proved more challenging.

These prerequisites have informed the definition of the classificatory categories of the stone elements to be filed, mainly as two-dimensional but also as three-dimensional form, pinpointing the key aspects to be incorporated to enable a digital management that, as desired, could be open, flexible, and plural:

- based upon the intrinsic characteristics: mineralogical identity, provenance, dating;
- based upon the previous locations: building element type and position;
- based upon the characteristics of the single piece: geometric configuration and processing techniques.

Without overlooking the fact that a true "virtual shop" is to be implemented, a sort of identification with the needs of the assumed user figures was deemed necessary, which led to considering: some historical-critical specifications to suit the scholars identified with the category of researchers (e.g., some data on the originating building); or some specific details that may be relevant for designers/buyers (such as those related to the specifics of the single pieces or the previous destination, but also the available quantities); or again, indications for the category of demolition specialists or other companies implementing other supply chain activities (e.g., the EWC code, although this is currently too general, and risk factors). A further consideration concerns the players involved in the dismantling sector because it is believed they can draw ideas both from knowledge and inclusion in a digital management chain of this waste if not real programmatic and pragmatic indications to better set up the deconstruction plan.

This consideration determined the information structure of the "operational tool" designed for this study (Tab. 1).

Each data necessary to implement an objective and effective database to return the extreme variability of valuable stone waste must respond to specific information characteristics which, in compliance with protocols or standards, make the content objective and repeatable.

In the absence of a currently shared international perspective on the problem, operational tools have been deduced from other sectors that propose solutions to the identified gap, albeit in a transitory form (Cf. Note to Tab. 1).

Parameter	Description
BASED UPON THE INTRINSIC CH	IARACTERISTICS
Material type	Natural/Artificial
Stone class	If available, petrographic and mineralogical aspects
Colour	Identifiable shade or dominant tonalities
Quarry	Locality, Denomination, GIS Coordinates, Active/Closed
Quarrying date	Exact date, if available, or estimated dating
BASED UPON THE PREVIOUS LO	
	Function and position with respect to the building
Interior/Exterior	Interior, exterior (exposure NSEW), both
Supporting structure	Wall/Arches/Vaults/Columns/Piers/
Cladding	Floors/ Wall facing/
Decorative element	Bases/Pilasters/Capitals/Friezes/Cornices/Corbels/Furniture/
Previous re-use	For an element with a possible previous use
	Information about the building of VSEWaste origin
Name of building	Actual denomination
Variant or former name	Original or different denomination
Original use	Original intended use
Current use	Actual intended use
Address	Name of street, Postcode, Town, Province, State
Geolocation	Latitude, Longitude
Original Customer	Appellative of the original building owner
Actual Customer	Appellative of the current building owner
Designer/s	Name, Surname, Qualification
Company/ies	Denomination
Dates of commission and completion	Exact date, if available, or estimated dating
Stylistic features	Architectural current
History of building	Brief Construction History
Significant alteration	Intervention type (Ordinary or extraordinary maintenance works/ Volumetry variation/), exact date, if
	available, or estimated dating
Current condition	Excellent/Good/Fair/Mediocre/Bad/Vary bad
Principal references	Main archival, bibliographic, photographic sources
BASED UPON THE CHARACTERI	
	Geometrical features
Туре	Ashlars for Supporting Structures
	Ashlars, Slabs, Tiles for Claddings
	Mouldings for Decorative elements
Dimensions	Greater side, Smaller side, Thickness, Radius, Other parameters related to the specific geometry of the
	element
Volume	To count the total volume of pieces with similar features
Shape	Regular/Irregular
	Production features
Primary processing	Related to extraction from the quarry
Secondary processing	Related to obtaining the element from the quarry block
Surface finish	Smoothing/Polishing/Bush hammering/
	Historical phases
Phase "Created"	Moment of laying
Phase "Maintened"	Moment of maintenance
Phase "Demolished"	Moment of removal
Concernation state	Conservation
Conservation state	Excellent/Good/Fair/Mediocre/Bad/Vary bad
Photographic records	To document the state of conservation
CER CODE	Riskiness
CER CODE	CER 1709 "Other construction and demolition waste" is currently applicable, although generic
Other factors	Other aspects related to the riskiness
Management name	Technical features
Measured parameter (1)	Result of the test carried out
Measured parameter (2)	result of the test carried out
 Attachments	Documents of the test contried out
Attachments	Documents of the test carried out

Notes The textual content requires no further specification. Concerning the iconographic apparatus that must reproduce the quality of the decommissioned stone resource in terms of chromatic, textures peculiarities, as well as the state of preservation in terms of the presence of anomalies, patina, degradation, reference should be made to international conventions or, in its absence, to specially designed guidelines.

For digital photographs, the 2016 F_version 4.0 form of the MIBACT_ICCD was considered a valid reference by appropriately declining the required guidelines: 1) file compression/extension format: .png for web-based viewing; raw for post-production; .tiff for professional viewing; 2) visualization, storage and processing program: Adobe Photoshop type or similar; 3) color depth: RGB or CMYK; 4) resolution 72 dpi for web and 300 dpi for quality faithful reproductions; 5) technical specifications: orthogonal shot of which to provide distance and color control device (ColorChecker) to carry out any post production operations [15].

The coding should be alphanumeric including place-type element-number shot-chronology.

For graphic conventions with which to describe degradation, if the photographic repertoire was not sufficient, the national and international normative panorama consulted was not considered effective and a specifically designed information convention was used.

Tab. 1. The criteria adopted for the cataloging of valuable stone elements.

3.2. BIM-BASED DIGITAL REGISTRY OF VALUABLE STONE ELEMENTS WASTE (VSEWASTE)

In order to optimize resources and results, the digitalization of the construction sector is leading to the reconfiguration of the entire supply chain processes in search of innovative approaches with a forecasting function to evaluate the envisioned solutions before their actual implementation. The CDWaste sector is no exception [10, 16–18]. The informative vocation of the BIM methodology, stemming from the possibility of associating data to the geometric-threedimensional virtualization of a building element, is driving the conception of the Material Passport [12, 19], the cataloging tool, which is conceptually close to the proposal here presented to encourage the reuse of valuable stone elements. However, this identification tool, since it does not include historical and cultural data, which instead for the particular category under consideration should be assessed in the same way as purely technical indicators, cannot provide solutions for its parametrization.

This led to a specific nature of this research, aimed at attaining the BIM-based Digital Registry of Valuable Stone Elements Waste, both tailored to the multidisciplinary parameters selected to provide a detailed description that would meet the needs of the various kinds of users and targeted towards being used by marketing platforms. The hypothesis of a restoration work envisaging the selective demolition of the envelope cladding slabs of Messina Central and Maritime Station allowed the outlining of a methodological path that can be applied to similar cases and, with the appropriate generalizations, to other classes of CDWaste to be preserved.

The Autodesk Revit 2022[®] software has been selected for the pilot study, as it is the most widely used parametric IT tool at the international level for research purposes. Depending on the content and operational requirements outlined, a procedure consisting of the following phases has been laid out:

- an in-depth documentary and diagnostic investigation to acquire the information for a multidisciplinary characterization of a building's valuable stone elements (Fig. 5);
- 2. the parametric modeling of the actual state of each element by conceiving a specific BIM object which represents the geometric configuration and whose informative content reflects the established classification criteria, including those aimed at its inherent historical and cultural heritage value (Fig. 6);
- the implementation of a preliminary "Registry of valuable stone elements" of a building, that is to say, in the BIM perspective, an abacus that gathers the cataloging of all the edifice's stone pieces and that serves as a support based on the systematized knowledge, to plan the maintenance and/or start pre-demolition audits (Fig. 7);

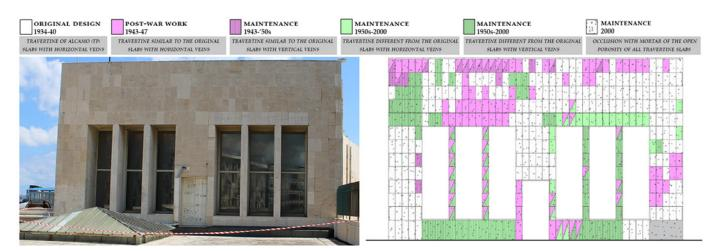


Fig. 5. An emblematic elevation of the Messina Maritime Station: the mapping of replacement and maintenance work on the slabs as it results from the documentary and diagnostic survey.

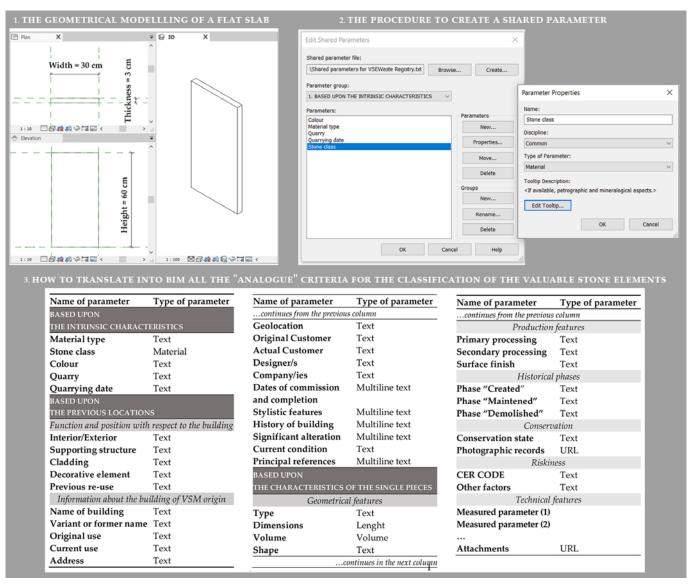


Fig. 6. The BIM object of the travertine slab at the scale of the LOD G: the geometric modeling of the stone element in its actual state and the informative modeling through the definition of multidisciplinary parameters, including the historical-cultural data.




Fig. 7. The Registry of the valuable stone elements of the Messina Station envelope cladding: the systematization of the documentary findings and diagnostic surveys aimed at supporting management plans and/or pre-demolition audits.

VSEWASTE REGISTRY - ABACUS 1 - BASED UPON THE INTRINSIC CHARACTERISTICS

R 🖬 🕞	🔒 🕥 • ¢	a • 🕫 • 🗧) = · 🖉 🕫 A 😡 · 🕈 🛃 🖼 🗄 · 🔻	Autodesk Revit 2	022 - Central	and Maritime Stati	on of Messina	a.rvt - Sche	edule: VSEWaste Registry - Ab	acus 1	• 88 👤 -	 - 🝃 (? •
File Ard	hitecture St	ructure Ste	el Precast Systems Insert Annotate Analy	ze Massing & Site C	ollaborate	View Manage	Add-Ins	Modify	Modify Schedule/Quantitie	•			
Properties P	arameters Co	olumns Rows	s Titles & Headers Appearance Element Split										
Modify Sche	dule/Quantiti	es											
VSEWast	te Registry - A	abacus 1 X	🔲 VSEWaste Registry - Abacus 2 🛛 USEWaste R	egistry - Abacus 3									
Maritime S	Station of N	Aessina - P	Passengers Building - Façade No.13 - Hypot	nesis of selective dem	olition								
			<vsewaste -="" 1="" abacus="" registry=""></vsewaste>			1							
			"Based upon the intrinsic characteristics"]							
A	8	С	D	E	F	1							
Material type	Stone class	Colour	Quarry	Quarrying date	Count]							
						_							
		Pinky	Alcamo (TP), Bros. Gatto, 37*59'19.7"N 12*57'43.0"E, Closed	late 1930s	198								
Natural	Travertine												
Natural	Travertine	Pinky/Beige	unkn.	1940s (estimated)	61								
Natural Natural Natural			unkn. unkn.	1940s (estimated) 1940s-50s (estimated)	61 19 105								

VSEWASTE REGISTRY - ABACUS 2 - BASED UPON THE PREVIOUS LOCATIONS

	• \$\$ • \$\$ • \$\$ \approx	0.0 📰 🗉 🖪	Autodesk Revit 2022 - Central and	Maritime Station of Messina.rvt -	Schedule: VSEWaste Registry - Abacus 2	· 893 🚨	· 🝃 🛞 ·	- 8 ×
					ify Modify Schedule/Quantities		. 🕷 🕕 .	
	s Columns Rows Titles & Headers App		vassing of site. Collaborate vie	w manage Add-ins Mot	moonly schedule/quantities			
Modify Schedule/Qua								
VSEWaste Registry	- Abacus 1 TSEWaste Registry -	Abacus 2 X 🖂 VSEWaste Registry	- Abacus 3					Ŧ
				Maritime Sta	tion of Messina - Passengers Buildi	ing - Façade No.13 - 1	Hypothesis of selective	demolition
					, 0	0	VSEWaste Registry -	
								-
							sed upon the previous	
Function and	d position with respect to the build					Information ab	out the building of VSEW	laste origin
A Interior/Exterior	Claddings Nam	C D e of building Variant or former na	E F me Original use Current use A	G	Geolocation Original Customer	Actual Customer 0	K Designer/s	
Exterior (exposure SW)	Envelope facing Marit	time Station of Messina None	Pailway complay Pailway complay C	amoo dalla Vattovadia Souara. Massi	na 38*11'20.6"N 15*33'45.9"E Ferrovie dello Stato #			hitert/Engineer
Coleria (exposure Svr)	Contradys record in the		prominely compression may compress on	inge one renorge opart, ness				inter Cogneter in
			Autodask Busit 2022 Control of	d Maritima Pastian of Marian	a Calculate MCD Hosts Decision - Alexand D			
	$\Rightarrow \cdot \Rightarrow \cdot \ominus = \cdot \checkmark \Rightarrow \land \land$				vt - Schedule: VSEWaste Registry - Abacus 2	· uu 📥	· 🕞 🔞 ·	
	Structure Steel Precast Systems		Massing & Site Collaborate N	/iew Manage Add-Ins N	Modify Modify Schedule/Quantities	•		
	Columns Rows Titles & Headers App	pearance Element Split						
	ties		- Abarra A					
	Abacus 1 VSEWaste Registry -	Abacus 2 X 🔲 VSEWaste Registr						
		Maritime Station	of Messina - Passengers Bui	lding - Façade No.13 - H	ypothesis of selective demolition			
- ►	-		VSEWast	e Registry - Abacus 2			·	- >
			"Based upor	n the previous locations	•			
			Information about	the building of VSEWaste of	origin			
	L		м	N		0		
	Company/ies	Dates of commission and completion		Stylistic fr	atures History of building			
	PACE-Peloritana Anonima Costruzioni Edil	1934 Preliminary design; 1938 Constru	uction work begins; 1939 Inauguration; 19	40 Completion of work Futurism	Designed as part of the program to upgrad	de Italian infrastructures in the	years of the Fascist period	
R 🗊 🛛		* 🕫 A 😡 • 🕈 📰 🖫 🗃	 	Central and Maritime Station of M	essina.rvt - Schedule: VSEWaste Registry - Aba	icus 2 🔹 🗛 👤	- 😭 💿 -	- 8 ×
			Analyze Massing & Site Collabo	vrate View Manage Add-	Ins Modify Modify Schedule/Quantities	••		
	Parameters Columns Rows Titles & He	eaders Appearance Element Split						
	chedule/Quantities							
VSEW	aste Registry - Abacus 1 📰 VSEWaste	e Registry - Abacus 2 X 🔲 VSEWa	ste Registry - Abacus 3					
	Maritime Station of Messina - Pa	ssengers Building - Façade No	13 - Hypothesis of selective	lemolition				
	VSEWaste Registry - Abacus 2							
	Based upon the previous location	ons"						
	Information about the building of VS	EWaste origin						
		P		Q		R		
s	ignificant alteration			Current condition Principal refer	inces			
period R	lepair of the damage caused by the bombing of the	e Second World War (1943)/Several mainten	nce works (1950s-2000)/Restoration (2000) Mediocre MART, Archiv	io del '900, Fund "Angiolo Mazzoni, Rovereto (TNI/FS	S Sezione Lavori (1947) Messin	a 1943-1947, la ricostruzione ferror	iaria. Palermo: Pezzino

VSEWASTE REGISTRY - ABACUS 3 - BASED UPON THE CHARACTERISTICS OF THE SINGLE PIECES

R 🖬 🕞 🗑 • 🖘 • ని • 🖨 😑 • 🖍 🖉 月	A @ · ◇ 📰 🖳 🗄 · ∓	Autodesk R	evit 2022 - Centra	al and Maritime Station of N	lessina.rvt - Schedule: VSEW	aste Registry - Ab	acus 3 🛛 🖌 🛱	A 🚨	. ·	₽ ⑦ ·	_ 8 ×
File Architecture Structure Steel Precast Syste		Massing & Sit	e Collaborate	View Manage Add	-Ins Modify Modify Sc	hedule/Quantitie	s 💿 •				
Properties Parameters Columns Rows Titles & Headers /	Appearance Element Split										
Modify Schedule/Quantities											
VSEWaste Registry - Abacus 1 VSEWaste Registry	- Abacus 2 🔲 VSEWaste Regi	stry - Abacus 3 🕽	ĸ								Ŧ
	Maritime Statio	n of Messina -	Passengers E	Building - Façade No.)	13 - Hypothesis of sele	tive demoliti	on				
			<vsewa< td=""><td>ıste Registry - Abacu</td><td>s 3></td><td></td><td></td><td></td><td></td><td></td><td></td></vsewa<>	ıste Registry - Abacu	s 3>						
		"Base	d upon the c	haracteristics of the	single pieces"						
Geometrical features	Production features			Historical phases		Conse	rvation	Riskiness		Technical features	
A B C D E F G	H I	J	к	L	м	N	0	Р	Q	R	
Count Type Width Height Thickness Volume Shape Pr	rimary processing Secondary processing	Surface finish Phas	e Created	Phase "Maintened"	Phase Demolished	Conservation state	Photographic records	CER CODE	Density X	RD-XRF (XRay Diffraction - F	luorescence)
Travertine Pinky											
14 Flat Slab 27.0 cm 60.0 cm 3.0 cm 0.005 m ⁴ Regular un	nkn. unkn.	Smoothing Origin	al Design 1934-40	Maintenance/Restoration 2000	Selective demolition 2022 (hyp.)	Mediocre	D:\Photos.pdf	CER 1709	2.37 g/cm3 D	(Travertine of Alcamo (TP)	VRD-XRF.pdf
172 Flat Slab 30.0 cm 60.0 cm 3.0 cm 0.005 m* Regular un	skn. unkn.	Smoothing Origin	nal Design 1934-40	Maintenance/Restoration 2000	Selective demolition 2022 (hyp.)	Mediocre	D:\Photos.pdf	CER 1709	2.54 g/cm3 D	(Travertine of Alcamo (TP)	XRD-XRF.pdf
3 Flat Slab 30.0 cm 70.0 cm 3.0 cm 0.006 m* Regular un	nkn. unkn.	Smoothing Origin	nal Design 1934-40	Maintenance/Restoration 2000	Selective demolition 2022 (hyp.)	Mediocre	D:\Photos.pdf			(Travertine of Alcamo (TP)_	
9 Flat Slab 30.0 cm 89.8 cm 4.0 cm 0.011 m* Regular un	nkn. unkn.	Smoothing Origin	nal Design 1934-40	Maintenance/Restoration 2000	Selective demolition 2022 (hyp.)	Mediocre	D:\Photos.pdf	CER 1709	2.54 g/cm3 D	(\Travertine of Alcamo (TP)_	XRD-XRF.pdf
Pinky: 198											

Fig. 8. The Registry of Valuable Stone Wastes: the thematic abacuses, sorted according to the three cataloging criteria, can be retrieved in the databases of the marketing platforms.

4. the extraction of the "Registry of valuable stone waste" from the previous and general inventory tool in order to gather the data of the pieces affected by the selective demolition intervention in thematic abacuses that can meet the query needs of the various kinds of users through commercialization platforms of which, in the later part of this paper, the simulation of an application will be illustrated (Figs. 8, 11 and 12).

3.3. MARKETING PLATFORMS MODELED ON MARKETPLACES

In the process of the digitization of CDWaste management [20–22], it is essential to thoroughly investigate the topic of sharing platforms; to verify their current development, the hypothesized structures, their limits, and their potential. The upcycling that, in this field, can be triggered by marketplaces is now indisputable, yet their presence in the construction waste sector is still somewhat limited and does not take off.

The literature of the last decade (2010-2021), published in Scopus, Web of Science, and ProQuest databases, has been systematically analyzed, along with the classification and ordering of marketplaces dealing with the construction sector, in order to get an overview of the trends in scientific production and to analyze those factors that are crucial for a sector-based and ITbased conduction of construction and demolition waste/ resources [23].

In the last two years, scientific production has increased by more than 30% over the previous years concerning the general topic of CDWaste reuse; 33 articles were selected for the specific considerations of this study, which numerically highlight the emerging nature of this field of investigation. These papers deal specifically with materials such as concrete (n = 13), bricks (n = 7), steel (n = 5), wood (n = 4), plastics (n = 3), glass (n = 1), for which, according to the authors, an easier path to reintroduction into the waste-resource chain exists. They can be divided into four research branches: 1) management methods, 2) benefits of using e-commerce, 3) models for an online marketplace linking sellers and buyers, and 4) constraints and potentials of a CDWaste marketplace.

Similar results emerged from the web survey of marketplaces, which highlighted many differently originated experiences that had been developed for:

- facilitating the recycling/reuse of a specific type of waste, the so-called "vertical waste";
- classifying, storing, and reselling materials or elements from rehabilitation interventions;
- offering exchange platforms and expert services referred to as "horizontal waste";
- linking scrap/waste producers with recyclers, retailers, and users.

The trend, as evidenced by the analysis of the scientific literature, describes a market aimed at concrete, brick, steel, and plastic components, for which there is the greatest demand for a second-use life, mainly resulting from recycling actions. Stone materials are equated to rocks or aggregates.

The specific features of the twenty-four marketplaces active on the international scene were analyzed, and three core categories were identified:

- platforms for the dissemination of circular economy principles that act as interfaces between supply and demand by working on projects, assessing/selecting requests of the best offer on the market, and looking for the most suitable market for a given offer (Business to Business – B2B);
- platforms where alongside an e-commerce catalog, there is a customer facilities section (Business to Consumer – B2C or Consumer to Business – C2B);
- 3. consumer-to-consumer platforms, such as eBay, where photo ads are posted to meet supply with demand (Consumer to Consumer C2C).

To understand which kind of structure should be given to the VSEWaste e-commerce platform, it is therefore essential to determine the specific properties of this



SALVOWEB, B2C started in the UK since the 1995 Fig. 9. Retrieving rare stone elements from active marketplaces.



CYRKL, B2B d start-up in the Repubblica Ceca since the 2015

particular section of CDWaste (classification criteria); the nature of the production basin (generation, storage, transformation places); the benefits and advantages associated with this organization mode through e-commerce (BIM-based Registry); the end users' profile. Only after these assessments have been performed can the best management mode be determined and the specific marketing platform structured.

An initial search for sections related to valuable stone elements within these instruments revealed a minimal presence, a territoriality of exchange confined by transportation reasons, a lack of data beyond quantities, and only sometimes of the exceptionality of waste.

The few examples found are illustrated here above (Fig. 9).

Concerning valuable stone waste, affected by the depletion of raw materials, obsolete and uneconomical work methods, and the lack of availability as a result of the policy of replacing rather than restoring, most notably in the field of 20th Century Architecture, it appears appropriate to imagine a platform conceived for reuse paths and, only if not achievable, recycling, in order to turn them into a resource again.

Designing an e-commerce tool dedicated to this class means choosing the most suitable structure which, as illustrated, follows four management methods: B2B (business to business) marketplaces between companies; B2C (business to consumer) between companies and consumers; C2B (consumer to business) between consumers and companies; C2C (consumer to consumer) between consumers.

In the CDWaste field, the surveyed platforms for mono-materials fall into the B2C category, i.e., waste collection consortia that interact with end-users. Those related to urban regeneration are of the C2C or C2B type; this means that large amounts of waste are offered by those who generate them as part of the selective demolition of large housing estates (not always digitized) to those who will then reuse them. The last category is predominantly B2B that are exchange platforms, from producers/collectors to storage and/or repair operators and then from these to consumers; they include complementary expertise services for companies willing to introduce circular economy principles in their waste sector.

The organizational model of a marketplace for VSE-Waste could be a combination of the four types (C2C; C2B; B2B; B2C). By having a waste producer as the origin and being directly addressed to other end users or to companies that take care of some repair/restoration interventions (resinating and plastering of slabs; cutting them into pieces of different sizes; addressing some forms of degradation, etc.) before returning them to the consumer's market. However, in this study, it was considered essential to add a supplementary category

ACTIONS OF AN OPTIMISED CIRCULAR PROCESS	FIGURES OF A <i>RENEWED</i> MARKETPLACE MODEL	FIGURES OF A DIGITISED TECHNICAL PROCESS
Management of VSEWaste BIM Model with informative contents on VSE Pre-demolition audit of VSE Waste management plan of VSEWaste Registry of VSEWaste from BIM Model	Sellers Consumer C_A Public or private subject Business B_A Company	Specialists Designers BIM Modelers Managers
	SELECTIV	VE DEMOLITION
Submission of VSEWaste Supply Uploading of the BIM-based Registry of VSEWaste Geolocation of VSEWaste	Sellers Consumer C_A Public or private subject Business B_A Company	Figures of the Marketplace Model Consumer C _A e Business B _A or its/his delegate Marketplace Team IT (Information Technology) Specialists For: BIM-based Database; webGIS; e-commerce platform Technical Specialists For: Quality Controls; Certifications
Search of VSEWaste for purchase Consultation of the marketplace platform <i>Based on technical features</i> Bargaining between the parties <i>Possible combinations:</i> $C_A 2 C_B$; $C_A 2 B_B$; $B_A 2 C_B$; $B_A 2 B_B$	Buyers Consumer C _B Public or private subject Business B _B Company	Figures of the Marketplace Model Consumer C _B e Business B _B or its/his delegate Marketplace Team Technical Specialists For: Advice on what to buy; Mediation of negotiation
Search of VSEWaste for Research Activity Consultation of the marketplace platform Also based on cultural and architectural features Cultural interchange between the parties Possible combinations: R2 C _A ; R2B _A	New category of Marketplace User Researcher R University, Local Authority, Cultural Association	ADD-ON Figures of the Marketplace Model Researcher R Marketplace Team IT Specialists and Technical Specialists For: Support to the Research Activity

Fig. 10. VSEWaste trading platform.

of users, that being researchers (universities, local authorities, cultural associations) who, by exploring and understanding the subject, could lead and promote the spread of a culture of conservation and reuse of these *"spolia* materials".

Moreover, as already noted above, by reviewing the current virtual showcases of reusable CDWaste, an almost absolute lack of information emerges for an in-depth functional evaluation prior to their purchase, which cannot be missing in the case of valuable stone elements derived from selective demolition. For this motif, an interface tool was conceived that provides a reasoned inventory of VSEWaste generated through BIM methodology.

The general structure conceptualized for the platform is above (Fig. 10).

A simulation complements the proposed conceptual revision of the marketplace structure to provide an example of what the operational implementation might look. The marketplace featured differs from the solutions found on the web in its target audience and in its strict dependence on the data associated with the BIM model of the building from which the valuable waste originates. Moreover, it also builds on the future CDWaste WebGIS platform. From the envisioned homepage, three paths should be possible, structured according to the objectives of the end user and based on progressive steps: "Let's sell", "Let's buy", and "Let's study" (Fig. 11).

The add-on path for Researchers, "Let's study", is displayed below: it has been introduced for the very first time in the course of this study for the Researcher R category (university, local authorities, cultural association), a new figure in the marketplace context; this category will be able to use a direct monitoring tool on the marketing of valuable CDWaste for research purposes or for orienting circular recovery/reuse policies, with the opportunity to refine the search by keywords (designer, style, timeframe, site, intended use) and then

× +		• - • •
← → C (a)		\$ ×
Z CD The Marketplace for t	he Reuse of the	valuable CDwaste!
$ \begin{array}{c} ^{\textcircled{\mbox{\tiny P}}} \\ & & & \\ \hline \end{array} \\ \begin{array}{c} & & \\$		Technical Support>Quality control/CertificationAdvice on what to buyMediation of negotiation
Are you a Consumer (C _A) or Busíness (B _A)? Let's Sell!	Are you a Con	sumer (C _B) or Busíness (B _B)? Let's Buy!
 Choose the valuable CDWaste category you sell Select the Material and Element Type Specify where the valuable CDWaste comes from Geolocate the building in the CDWaste webGIS Insert the Registry of the valuable CDWaste into the marketplace database Extract data from the BIM Model by organising them based upon the intrinsic characteristics, the previous locations and the characteristics of the single pieces 	Select 2. Fi Specify where t look for the new Indicate the city and t 4. Consult the Make your choice after 1	aluable CDWaste category you need the Material and Element Type ind your nearest supplier he valuable CDWaste will be used and arest supplier in the CDWaste webGIS 3. Make your choice the supplier of the stock you are interested in Registry of the valuable CDWaste having found out the intrinsic characteristics and the characteristics of the single pieces
4. Submít your stock ín the marketplace platform as a supplier		demand in the marketplace platform
Are you a Re Let's s		
1. Choose the valuable CDWas	te category you want to Il and Element Type ectural features you are	ínterested ín
3. View where the valuable CDwa Find the suppliers by selecting	ste you are looking for i	s located
4. Choose the building you indicate the city and the bu	want to examine in dep	oth
5. Consult the related Registry of the valuable Examine in depth the intrinsic characteristics, the previ		
6. Submít your research questí		옷은 방송은 이 것은 것은 것 같아요. 것 같아요. 것 같아요. 정말 것 같아요. 것 같아요. 집 집 같아요. 집 집 집 집 집 집 집 집 집 집 집 집 집 집 집 집 집 집 집
contact fag	terms & conditions	privacy policy

Fig. 11. The simulation of the marketplace "Valuable CDWaste". From its homepage, the three paths: "Let's Sell!" for Consumer CA e-Business BA; "Let's Buy!" for Consumer CB e-Business BB; "Let's Study!" for Researcher R.

further deepen it by downloading the BIM abacuses entered by the CA/BA user. So, the platform's usage has been simulated through a scenario of selective demolition of a façade of the Maritime Station of Messina cladding slabs, for which the VSEWaste BIM-based Registry is provided (Figs. 5–8). It was supposed that the Archaeology, Fine Arts, and Landscape Superintendence for the provinces of Siena, Grosseto, and Arezzo, has to provide guidelines for a (hypothetical) restoration of the pinkish Villanova (SI) travertine cladding of the Siena Station. The cladding was designed by the same Angiolo Mazzoni, for which it could consult the marketplace to check the scope of slab supply from a building with comparable historical-architectural peculiarities (Fig. 12).

4. BARRIERS TO THE CIRCULAR MANAGEMENT OF THE IMPLEMENTED TOOL AND HYPOTHESIS OF OVERCOMING

The dealing of CDWaste, from their generation to integration as a resource, in essence, presents the critical issues attributable to:

Image: Solution of the state of the serve of the ser
Let's sell! Let's buy! Let's study! Researcher(R) Let's sell! Let's buy! Let's study! Researcher(R) Let's sell! Eusiness (b,) Consumer (C,) Consumer (C,) Let's study! Researcher(R) Let's sell! Eusiness (b,) Consumer (C,) Let's study! Researcher(R) Let's sell! Eusiness (b,) Consumer (C,) Let's study! Researcher(R) Let's sell! Eusiness (b, Consumer (C,) Let's study! Researcher(R) Let's sell! Eusiness (b, Consumer (C,) Supporting Structure 'Cladding 'Supporting Structure 'Cladding Ashar Silab Tile 'Decorative element 'Decorative element 'Sone Sone Sone
With Market Provided and the second secon
MARKETPLACE Mediation of negotiation 1. Choose the valuable CDWaste category you want to study 2. Indicate the cultural and architectural features you are interested in fill out the form Select the Material Select the Element Type > Clay > Supporting Structure > Clay Supporting Structure > Clay > Supporting Structure > Clay > Supporting Structure > Clay > Supporting Structure > Solose Ashlar Slab Tile > Decorative element DESIGNER Other > Decorative element > Wood Stoke the valuable CDwaste you are looking for is located
Select the Material Select the Element Type > Clay > Supporting Structure > Clading > Supporting Structure > Glass Ashlar > Metal Slab > Polymer Tile > Decorative element DESIGNER Travertine Decorative element Wood NITENDED USE RAILWAY COMPLEX Style PINKY TRAVERTINE
Select the Material Select the Element Type > Clay > Supporting Structure > Clading > Supporting Structure > Glass Ashlar > Metal Slab > Polymer Tile > Decorative element DESIGNER Travertine Decorative element Wood NITENDED USE RAILWAY COMPLEX Style PINKY TRAVERTINE
> Concrete > Clading > Glass Ashlar > Metal Slab > Polymer Tile > Decorative element DESIGNER Granite AngloLO MAZZONI Marble Travertine Other > Decorative element Wood NITENDED USE S. View where the valuable CDwaste you are looking for is located Information returned from the CDWaste webGIS
Other > Wood 3. View where the valuable CDwaste you are looking for is located Information returned from the CDWaste webGIS
Other > Wood 3. View where the valuable CDwaste you are looking for is located Information returned from the CDWaste webGIS
Other > Wood 3. View where the valuable CDwaste you are looking for is located Information returned from the CDWaste webGIS
Other > Wood 3. View where the valuable CDwaste you are looking for is located Information returned from the CDWaste webGIS
3. View where the valuable CDwaste you are looking for is located Information returned from the CDWaste webGIS
Information returned from the CDWaste webgis
Maritime Station
No other results from the marketplace database
4. Choose the building you want to examine in depth
Fill out the form. CITY MESSINA
BUILDING MARITIME STATION
5. Consult the Registry of the valuable CDW aste uploaded in the marketplace database
Pinky travertine slabs of the Maritime Station of Messina
Information and materials returned from the Marketplace database
Summary of BIM Parameters QUARY Bros. Gatto, Alcamo(TP) Deveload the BIM abacuses wBased upon the intrinsic characteristics Bros. Gatto, Alcamo(TP)
Bros. Gatto, Alcanuo(TP) Stros. Gatto, Alcanuo(TP) Stros. Gatto, Alcanuo(TP) Stros. Gatto, Alcanuo(TP) Private subject
CURRENT CONDITION Medicore Wessina
INTERIOR/EXTERIOR Exterior (exposure SW)
COUNT 198 Download the Attachements
T Attachments
6. Submit your research question in the marketplace platform
Fill out the form
FIGURE OF THE MARKETPLACE MODEL WRITE YOUR RESEARCH QUESTION Researcher R: Name, surname, and Institution name IN WHICH OTHER ARCHITECTURES OF THE 1930s-40s WAS THE ALCAMO
SUPERINTENDENCE OF SIENA, GROSSETO AND AREZZO* DINKY TRAVERTINE USED AS A THIN CLADDING OF AN ENVELOPE?
QUALIFICATION WHAT HAPPENED TO THE SLABS THAT WERE DISPOSED OF IN THE PAST? Role in University, Local Authority, or Cultural Association WHAT ARE THE POLICIES ADOPTED BY THE RAILWAY AUTHORITY FOR
OUDALIFICATION QUALIFICATION Role in University, Local Authority, or Cultural Association WHAT HAPPENED TO THE SLABS THAT WERE DISPOSED OF IN THE PAST? UALIFICATION WHAT ARE THE POLICIES ADOPTED BY THE RAILWAY AUTHORITY FOR COWASTE?
CONTACTS Address, Email, Phone number
SIENA, email@net.com* SUBMIT YOUR RESEARCH QUESTION
contact faq terms & conditions privacy policy
* This is an hypothesis to show the marketplace simulation.

Fig. 12. The simulation of the marketplace: the path "Let's study!".

- cultural barriers, a lack of awareness/discomfort with the waste problem;
- institutional barriers, absence/lack of oriented policies and regulations;
- operational barriers, disorganization/fragmentation of supply/processing/ marketing chains;
- digital barriers, inadequacy/ deficiency of BIM digitization of the historic-architectural heritage;
- commercial barriers, and lack/neglect of an effective market for matching supply and demand.

The digitalization of an infrastructure, such as the one elaborate, which starts from the places where CDWaste is produced, in this case, VSEWaste, and goes all the way to the conception of a georeferencing system of the operators involved in the processes of selective dismantling, recycling/reuse, and marketing, is definitely a fundamental part of the environmental issue with the introduction of circular economy criteria aimed at addressing the entire lifecycle.

However, the effectiveness of the proposal presented lies not only in the inclusion of a single conceptual framework of the entire chain, including all the operational and commercial figures concerned but also in having to encompass the cultural grounds by providing accessibility to researchers. Their action of exploring and deepening the process may include, besides the potential of digital management of VSEWaste, also the limits that can be identified in the following issues:

- the dissemination of a new cultural and strategic approach triggered by the synergy between ecological transition and digitization of processes;
- the management of this digital application, carried out by an entity, whether institutional or corporate, but uniquely in charge of the implementation and protection (control, supervision) actions from a legislative, procedural, operational, perspective, etc;
- the funding of the entire sector, including its digital transition (BIM, Marketplace, GIS), with incentives to make the adoption of a different cultural model "attractive";
- the preparation of information models of historical heritage buildings, in addition to serving for main-

tenance actions, could be optimized to facilitate obtaining the Registry of Valuable Stone Waste if conducted with a view to the Material Passport.

Surveying the marketplaces operating in the field of waste has highlighted some significant factors: a structured running by Local Authorities that see in this marketing tool the possibility to implement ZeroWaste strategies; a geographical perimeter that paradoxically reflects national and not global boundaries; the total absence of shared parameters for an informed choice.

Accordingly, one of the main important points has been the consideration that the envisioned instrument had to open to the intellectual panorama in a bid to entrust to cultural management, even before that regulatory or political, specific intangible assessments concerning ecological benefits, digital advantages, safeguarding requirements, etc.

A further observation concerned geographical boundaries: it is desirable to have a window on the world, but the mobilization of VSEW needs to define its radius of influence, both reasonable and commensurate with logistics and transport rates. The perimeter, even for government conduction, should be, as in the US case, georeferenced, highlighting, on variable kilometric ranges, all the operators that enable the implementation of an organized process: from the construction sites to the places of conservation/storage and rehabilitation (repair, restoration).

Last, yet that structured the tool in its earliest formulation, is the consideration of the informative apparatus, which is currently very reductive in these systems of running waste. Although digital methodologies have been available for quite some time now, applications have not yet been conceived that can support different scenarios and variable management plans in relation to criteria determined on a case-by-case basis. This has led to the adoption of a BIM-based VSEWaste Registry, which down-stream of a demolition worksite modeling, which may soon become State Law, can automatically provide the Passport Material, adopted as early as the design stage of the building, to keep track of the stock of resources available throughout the whole lifecycle of buildings. Its transposition to existing buildings is what has been attempted in this study to assess its effectiveness with reference to a theme – the decommissioning and restoration of modern architecture – and then to a specific case: the reuse of stone slabs decommissioned during maintenance work on representative architectures.

In the short term, it is difficult to imagine the implementation of a new technological-productive chain for these specific resources due to the absence of appropriate investments; policies promoting selective dismantling; involvement of the territory and the businesses in the development of a circular economy; deterrent taxes on landfill; an institutional culture; technological and information cooperation between start-ups and companies able to foster new future business models; a government policy able to regulate this fledgling market, through regulatory acts and economic-commercial criteria [24].

However, it is possible to benefit from an operative transfer from related fields. The digital platform Tech-Marketplace, which has been active since 2015 in the energy/sustainability/smart building fields, works in this direction by showcasing innovative start-ups and SMEs to establish effective partnerships; providing support for "anticipating change" by describing emerging technologies and industry trends (updated to 2019).

The CDWaste sector would require an incubator capable of systematizing the best practices in the institutional, cultural, operational, and commercial domains to structure an effective management system.

5. A SHORT-TERM OPERATIONAL PROGRAM

Implementing the proposed approach to manage the fate of decommissioned valuable stone elements, and in general for CDWaste to be preserved, requires procedural changes that must be operationally concerted in short-, medium- and long-term programs. Downstream of all that has been experimented with, the methodology articulated in the four phases illustrated should be considered a correct practice to achieve when fully operational due to a normative, cultural, and professional coordination leading to the layering of progressive digital information, functional to knowledge, preservation, and enhancement of the architectural heritage, in the case under consideration the Modern one.

An immediate development for the protection of decommissioned valuable stone elements, imagining their reinsertion in a commercial circuit as spoliation material, may involve the preparation of a digital register, starting from the analog catalog, in view of a complete Materials Passport derived from H-BIM/GIS oriented reproductions of each architectural asset. This first product, with scientifically prepared textual and iconographic specifications, in place already drafted for the pink Alcamo travertine cladding of the Messina Maritime Station, could be included in a dedicated marketplace with commercial but also cultural values. This implementation could allow the public (MIBACT, UNESCO, etc.) or private (DO.CO.MO.MO, GBC Italia, etc.) management protection that follows the cultural heritage of our architectural heritage for the entire life cycle, from cradle to cradle.

6. REFERENCES

- European Commission (2016) Protocollo UE per la gestione dei rifiuti da costruzione e demolizione. https://ec.europa.eu/docsroom/documents/20509/attachments/1/translations/it/renditions/ native. Accessed on June 18, 2021
- [2] European Commission (2018) Orientamenti per le verifiche dei rifiuti prima dei lavori di demolizione e di ristrutturazione degli edifici. Gestione dei rifiuti da costruzione e demolizione nell'UE. https://ec.europa.eu/docsroom/documents/31521/attachments/1/ translations/it/renditions/native. Accessed on June 18, 2021
- [3] European Commission (2019) European Construction Sector Observatory. EU construction sector: in transition towards a circular economy. https://ec.europa.eu/docsroom/documents/34904. Accessed on June 18, 2021
- [4] Bernard JF, Bernardi P, Esposito D (2008) Il reimpiego in architettura. Recupero, trasformazione, uso. Collection de l'École française de Rome 418, Roma
- [5] Salvo S (2005) Appunti per un approccio critico a margine degli interventi sui rivestimenti dell'architettura razionalista. In: Van Riel S, Ridolfi A (a cura di) La conservazione dell'architettura moderna. Il caso Predappio: fra razionalismo e monumentalismo. Atti del convegno di Studi Predappio, 26-27 settembre 2003. Alinea Editrice, Firenze, pp 146–163
- [6] Eiffage Construction. Ristrutturazione della Grande Arche, La Défense, Puteaux, Paris La Défence. https://www.eiffageconstruction.com/expertise/showcase-projects/renovation-of-thegrand-arche. Accessed on August 25, 2021

- [7] Ferrero M, Arena G, Ciardiello A, Rosso F (2021) La facciata marmorea della Casa delle Armi di Luigi Moretti: analisi conoscitiva e sperimentale finalizzata alla modellazione digitale. In: Sicignano E (ed) Design and construction Tradition and innovation in the practice of architecture. EdicomEdizioni, Monfalcone, pp 444–458
- [8] Ferrovie: l'intervento del Centro studi Tradizione e Partecipazione sui lavori nella stazione di Reggio Calabria. https://www. ferrovie.info/index.php/it/13-treni-reali/5925-ferrovie-l-intervento-del-centro-studi-tradizione-e-partecipazione-sui-lavori-nella-stazione-di-reggio-calabria. Accessed on September 20, 2021
- [9] Cernaro A (2021) Esperienze di Moderno a Messina: la Stazione Centrale e Marittima di Angiolo Mazzoni. Dalla Construction History agli oggetti H-BIM per la conservazione dei rivestimenti lapidei «moderni». Doctoral dissertation, Università Mediterranea, Reggio Calabria
- [10] CONDEREFF. Construction & demolition waste management policies for improved resource efficiency, Interreg Europe 2018-2023. https://www.interregeurope.eu/condereff/. Accessed on June 10, 2021
- [11] Cernaro A, Fiandaca O, Lione R, Minutoli F, Palmero Iglesias LM (2022) L'improrogabile digitalizzazione della filiera di RCD. In: Carcel Cárrasco J, Palmero Iglesias LM, Martínez Corral A (a cura di) Circular economy and life-cycle analysis in buildings, 1st International Conference on Sustainable Construction and Demolition, Valencia, Spain, 17-18 November 2021, 3ciencias, Alcoy (Alicante), pp 65–78
- [12] BAMB-Buildings as Material Banks, Horizon 2020-2015-2018. https://www.bamb2020.eu. Accessed on October 15, 2021
- [13] Direttive regionali per l'applicazione da parte dei comuni delle disposizioni di cui alla L.R. 19.12.2007 n. 45 e s.m.i., L'Aquila 2010
- [14] DOCOMOMO (DOcumentation and COnservation of buildings, sites and neighbourhoods of the MOdern MOvement) Italia: https://www.docomomoitalia.it/ (accessed on January 22, 2021); Minimum Documentation Fiche: http://www.docomomo.ec/ Portals/0/Old/Minimum-fiche.pdf (accessed on September 18, 2021); Full Documentation Fiche: http://docomomo.ec/Portals/0/ Old/Maximum-fiche.pdf (accessed on September 18, 2021)

- [15] Berardi E (a cura di) (2016) MIBACT_ICCD Normativa F Fotografia versione 4.00. Strutturazione dei dati e norme di compilazione. http://www.iccd.beniculturali.it/getFile.php?id=8144. Accessed on August 10, 2022
- [16] Altamura P (2020) Ecoprogettazione e approccio circolare in edilizia. ENEA Progetto Atelier – Lombardia Circolare, Ecoprogettazione e modelli di business circolari e collaborativi 2020. https://www.unioncamerelombardia.it//images/file/APolAmbGPP/Altamura_2_16_12_2020.pdf. Accessed on June 12, 2021
- [17] Won J, Cheng JC, Lee G (2016) Quantification of construction waste prevented by BIM-based design validation: Case studies in South Korea. Waste management 49:170–180. https://doi. org/10.1016/j.wasman.2015.12.026
- [18] Akbarieh A, Jayasinghe LB, Waldmann D, Teferle FN (2020) BIM-Based End-of-Lifecycle Decision Making and Digital Deconstruction: Literature Review. Sustainability 12:2670. https://doi.org/10.3390/su12072670
- [19] Heinrich M, Lang W (2019) Material Passports Best practice. Technische Universität München/ BAMB, München. https:// www.bamb2020.eu/wp-content/uploads/2019/02/BAMB_MaterialsPassports_Best Practice.pdf. Accessed on June 12, 2021
- [20] Ahankoob A, Khoshnava SM, Rostami R, Preece C (2012) BIM perspectives on construction waste reduction. In: Proceedings of the Management in Construction Research Association (MiCRA). Postgraduate Conference, Kuala Lumpur, Malaysia, 5–6 December 2012, pp 195–199
- [21] Liu Z, Osmani M, Demian P, Baldwin A (2015) A BIM-aided construction waste minimization framework. Autom Constr 59:1–23
- [22] Rose CM, Stegemann JA (2018) From waste management to component management in the construction industry. Sustainability 10:229
- [23] Bringezu S, Bleischwitz R (2017) Sustainable Resource Management: Global Trends, Visions and Policies. Routledge, New York
- [24] Luciano A, Cutaia L, Cioffi F, Sinibaldi C (2021) Demolition and construction recycling unified management: The DECO-RUM platform for improvement of resource efficiency in the construction sector. Environ Sci Pollut Res 28:24558–24569